

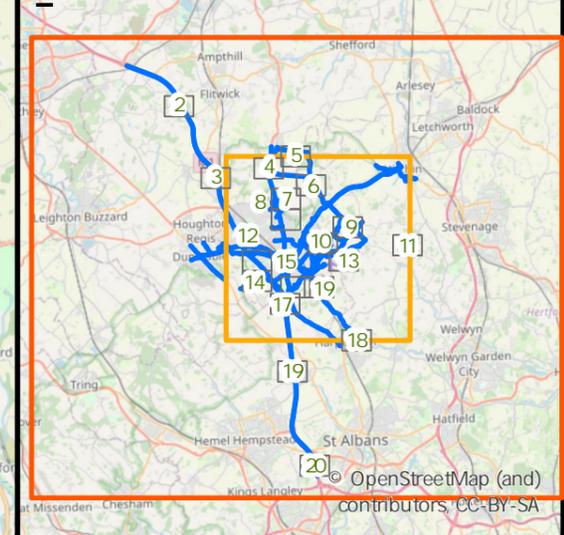
This drawing may contain mapping by permission of Ordnance Survey on behalf of HMSO © Crown Copyright and database rights 2019 Ordnance Survey 0100031673

All structure positions are indicative. The proposed works will be subject to detailed design development. The changes will be within limits of deviation specified in the Development Consent Order.

Legend

- Modelled road network
- Grid area
- Air Quality Management Area
- Modelled ecological receptor

First Issue	AB	TC	CS	30/11/21	P01
Revision History	Drawn	Checked	Approved	Date	Rev.

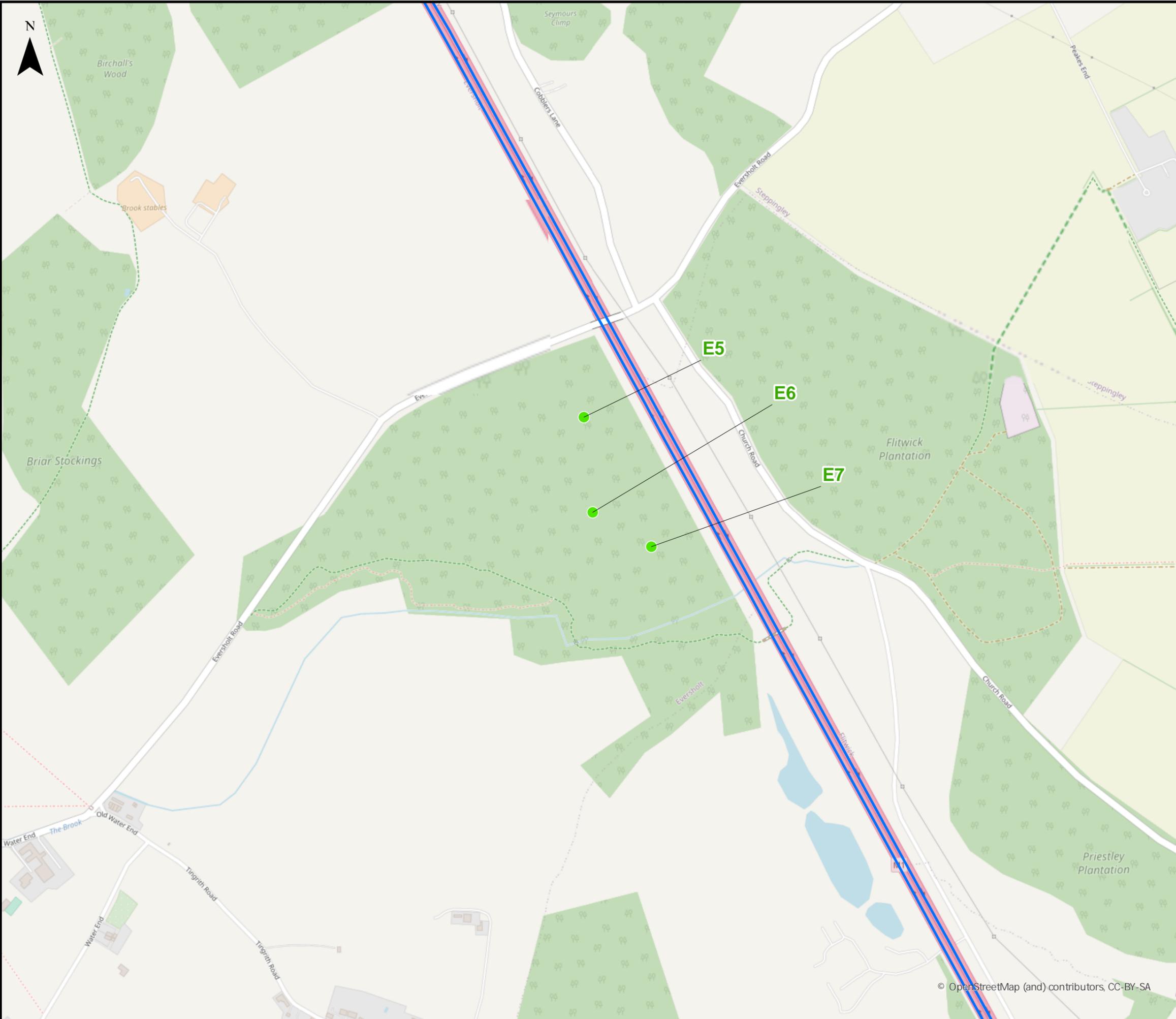


Luton Rising
 Our airport. Our community. Our planet.
 Luton Rising
 Hart House Business Centre
 Kimpton Road, Luton, LU2 0LA
 www.lutonrising.org.uk

**London Luton Airport
 Development Consent Order**

Drawing Title
Figure 7.3b Modelled ecological receptors
 Page: 1 of 20

Purpose of issue		Suitability	
SUITABLE FOR INFORMATION		S2	
Drawn	Checked	Approved	Date
AB	TC	CS	30/11/21
Scale	Size		
1:132,000	A3		
DCO Application Ref.		DCO Document Ref.	
TR020001			
Drawing Number			Revision
LLADCO-3C-ARP-000-DR-YE-0110			P01
Project - Phase - Originator - Asset/Zone - Sub Asset - Type - Disc. - Number			



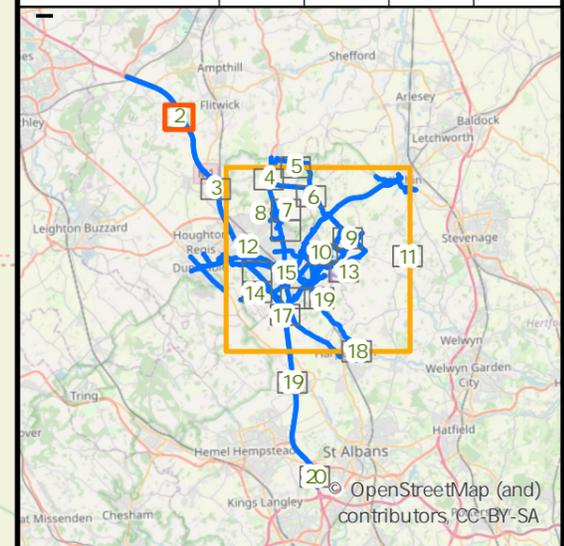
This drawing may contain mapping by permission of Ordnance Survey on behalf of HMSO © Crown Copyright and database rights 2019 Ordnance Survey 0100031673

All structure positions are indicative. The proposed works will be subject to detailed design development. The changes will be within limits of deviation specified in the Development Consent Order.

Legend

- Modelled road network
- Grid area
- Air Quality Management Area
- Modelled ecological receptor

First Issue	AB	TC	CS	30/11/21	P01
Revision History	Drawn	Checked	Approved	Date	Rev.



Luton Rising
 Our airport. Our community. Our planet.
 Luton Rising
 Hart House Business Centre
 Kimpton Road, Luton, LU2 0LA
 www.lutonrising.org.uk

**London Luton Airport
 Development Consent Order**

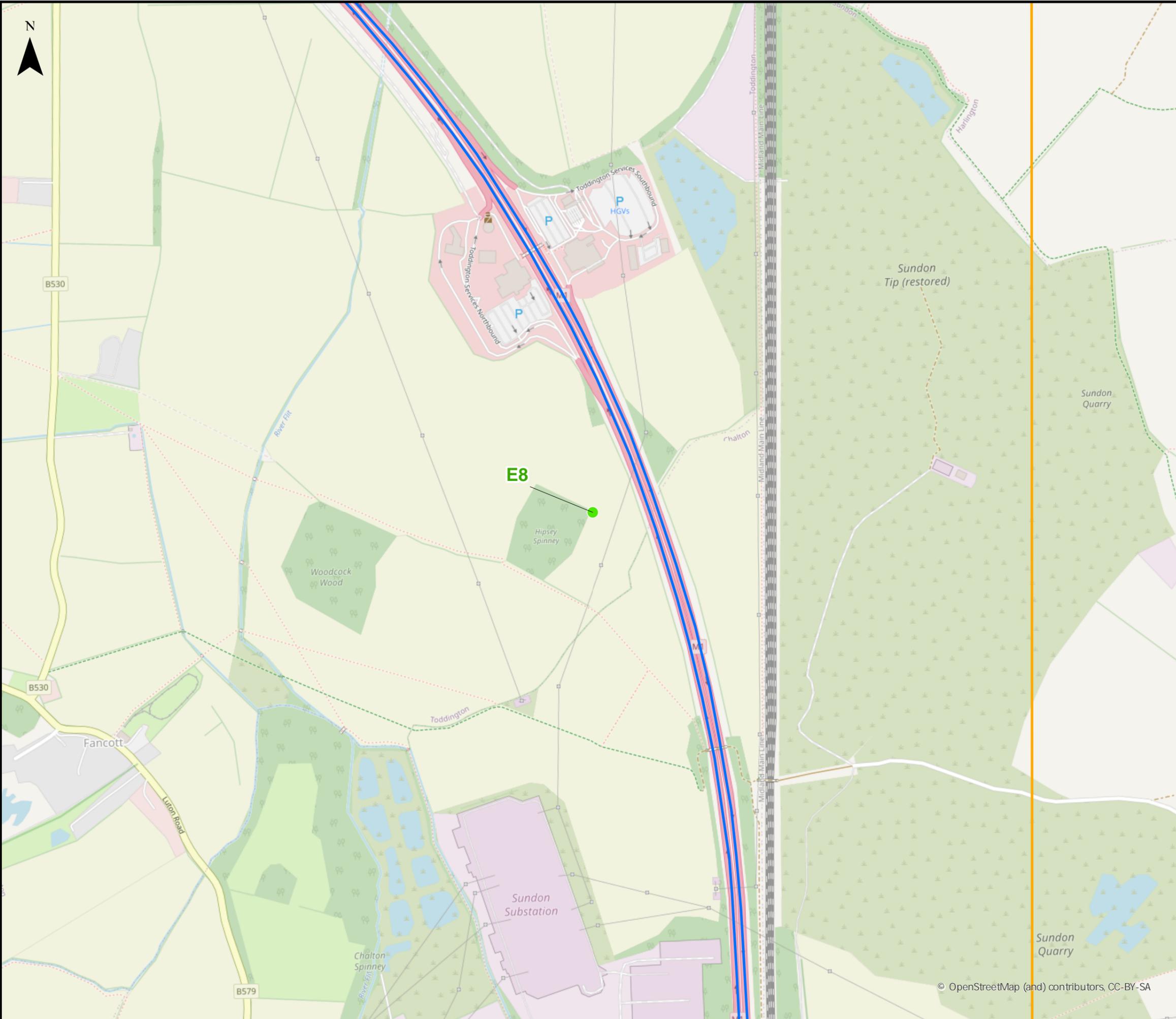
Drawing Title
Figure 7.3b Modelled ecological receptors
 Page: 2 of 20

Purpose of issue SUITABLE FOR INFORMATION				Suitability S2	
Drawn AB	Checked TC	Approved CS	Date 30/11/21	Scale 1:7,000	Size A3

DCO Application Ref. TR020001	APFP Regulation	DCO Document Ref.
----------------------------------	-----------------	-------------------

Drawing Number LLADCO-3C-ARP-0000-DR-YE-0110	Revision P01
---	-----------------

© OpenStreetMap (and) contributors, CC-BY-SA

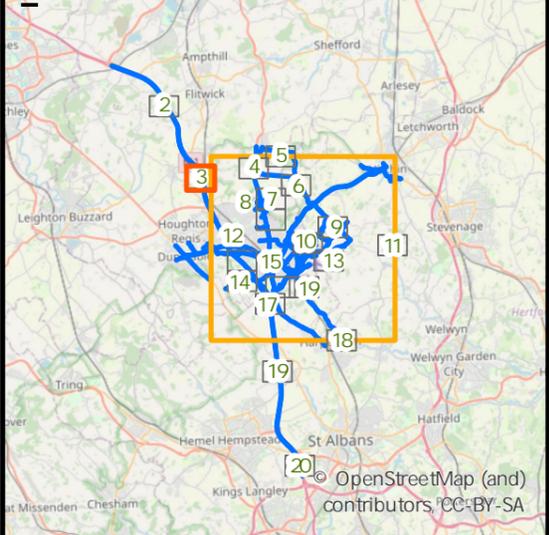


This drawing may contain mapping by permission of Ordnance Survey on behalf of HMSO © Crown Copyright and database rights 2019 Ordnance Survey 0100031673
 All structure positions are indicative. The proposed works will be subject to detailed design development. The changes will be within limits of deviation specified in the Development Consent Order.

Legend

- Modelled road network
- Grid area
- Air Quality Management Area
- Modelled ecological receptor

First Issue	AB	TC	CS	30/11/21	P01
Revision History	Drawn	Checked	Approved	Date	Rev.



Luton Rising
 Our airport. Our community. Our planet.
 Luton Rising
 Hart House Business Centre
 Kimpton Road, Luton, LU2 0LA
 www.lutonrising.org.uk

**London Luton Airport
 Development Consent Order**

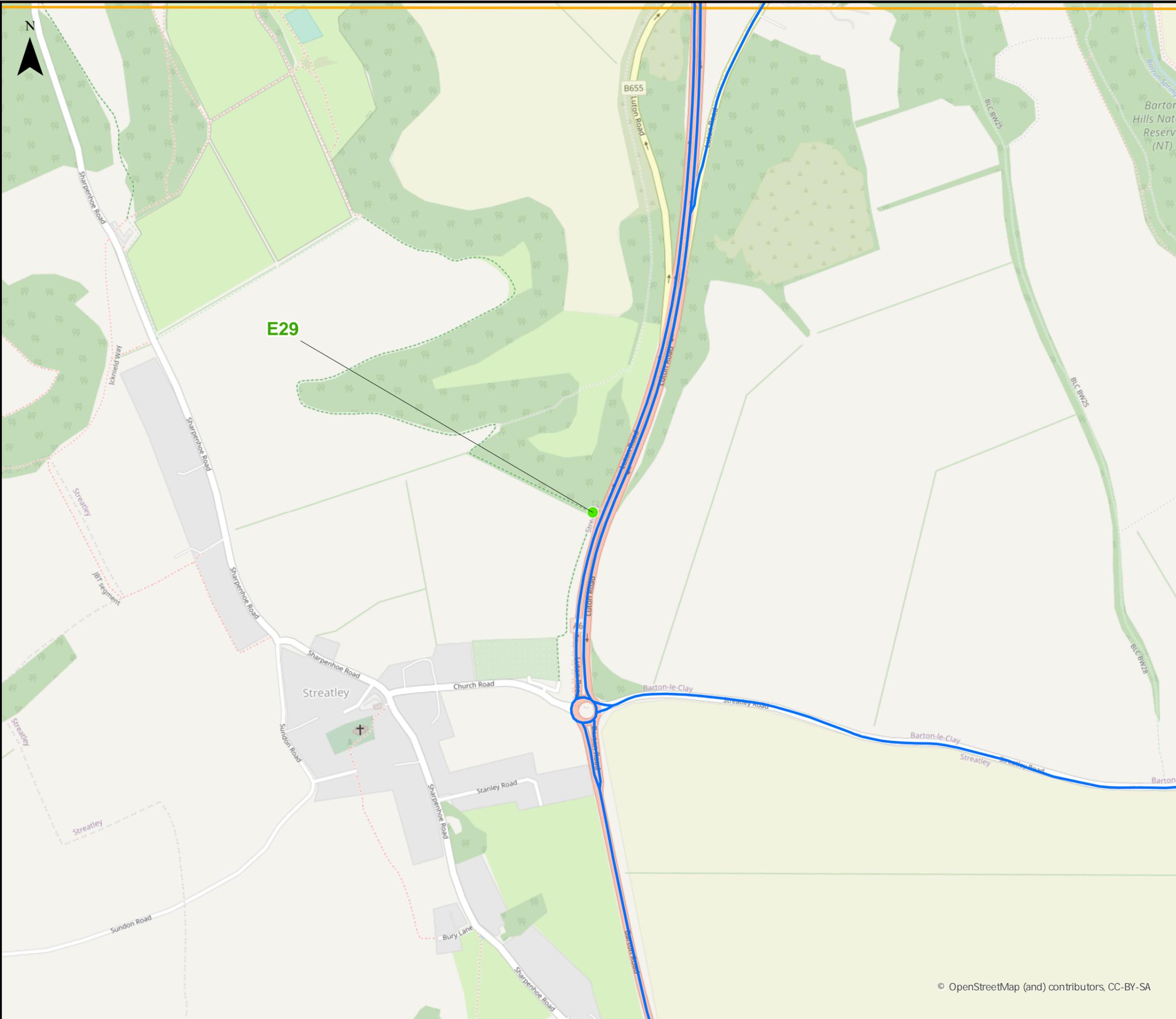
Drawing Title
 Figure 7.3b Modelled ecological receptors
 Page: 3 of 20

Purpose of issue SUITABLE FOR INFORMATION				Suitability S2	
Drawn AB	Checked TC	Approved CS	Date 30/11/21	Scale 1:7,000	Size A3

DCO Application Ref. TR020001	APFP Regulation	DCO Document Ref.
----------------------------------	-----------------	-------------------

Drawing Number LLADCO-3C-ARP-0000-DR-YE-0110	Revision P01
---	-----------------

© OpenStreetMap (and) contributors, CC-BY-SA



E29

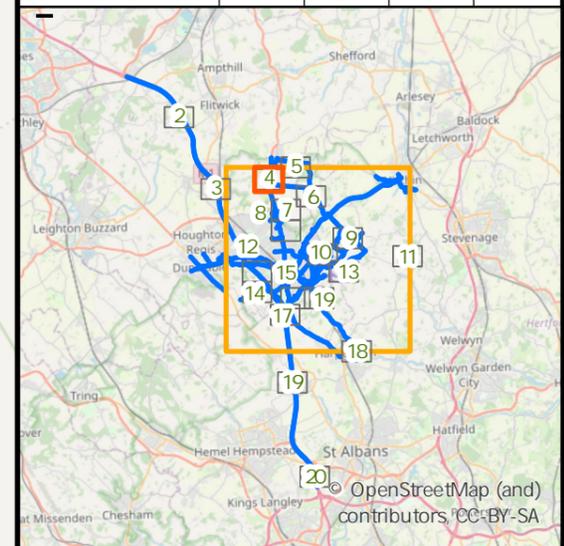
This drawing may contain mapping by permission of Ordnance Survey on behalf of HMSO © Crown Copyright and database rights 2019 Ordnance Survey 0100031673

All structure positions are indicative. The proposed works will be subject to detailed design development. The changes will be within limits of deviation specified in the Development Consent Order.

Legend

- Modelled road network
- Grid area
- Air Quality Management Area
- Modelled ecological receptor

First Issue	AB	TC	CS	30/11/21	P01
Revision History	Drawn	Checked	Approved	Date	Rev.



Luton Rising
 Our airport. Our community. Our planet.
 Luton Rising
 Hart House Business Centre
 Kimpton Road, Luton, LU2 0LA
 www.lutonrising.org.uk

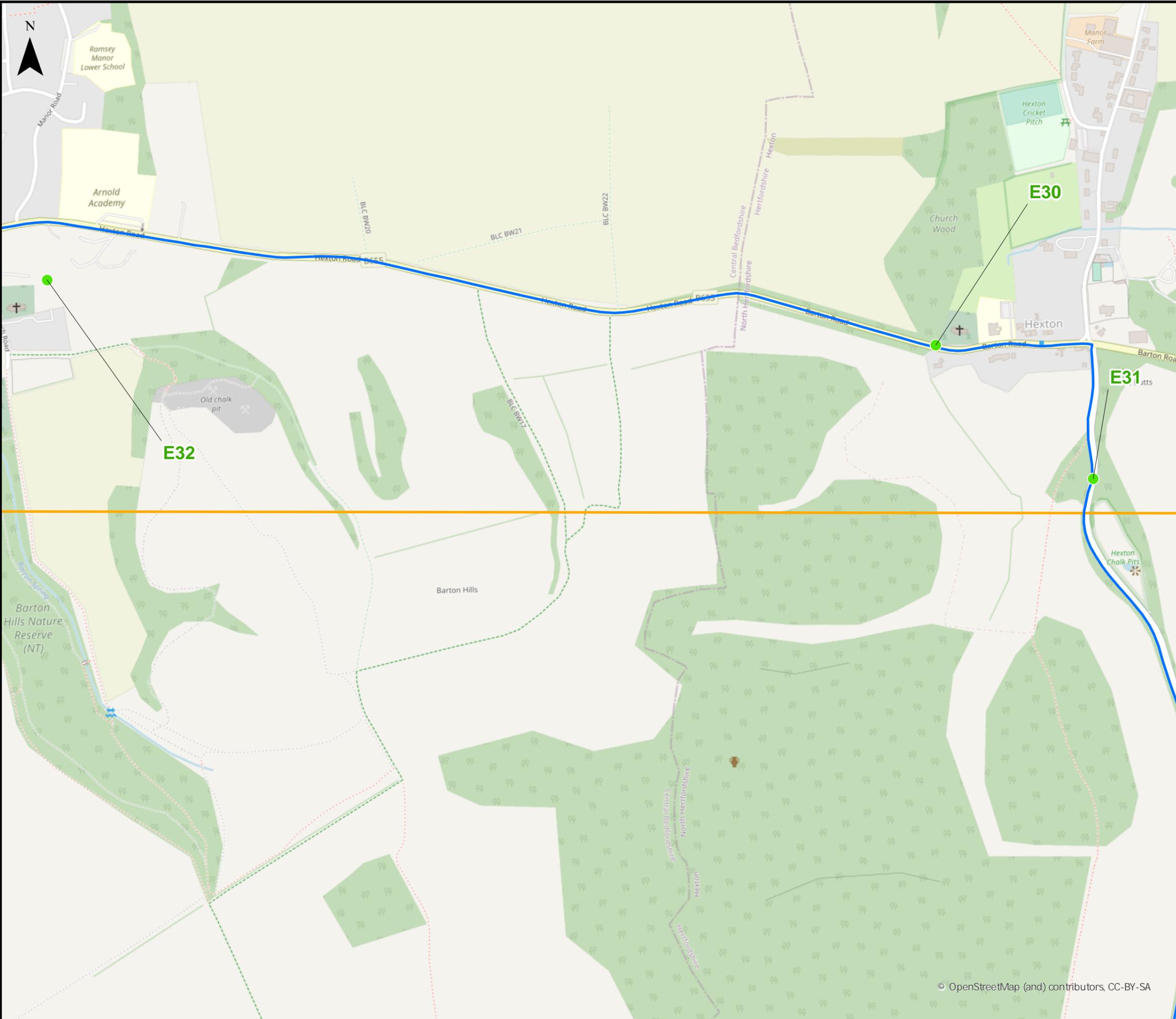
**London Luton Airport
 Development Consent Order**

Drawing Title
Figure 7.3b Modelled ecological receptors
 Page: 4 of 20

Purpose of issue SUITABLE FOR INFORMATION				Suitability S2	
Drawn AB	Checked TC	Approved CS	Date 30/11/21	Scale 1:7,000	Size A3

DCO Application Ref. TR020001	APFP Regulation	DCO Document Ref.
----------------------------------	-----------------	-------------------

Drawing Number LLADCO-3C-ARP-000-DR-YE-0110	Revision P01
--	-----------------

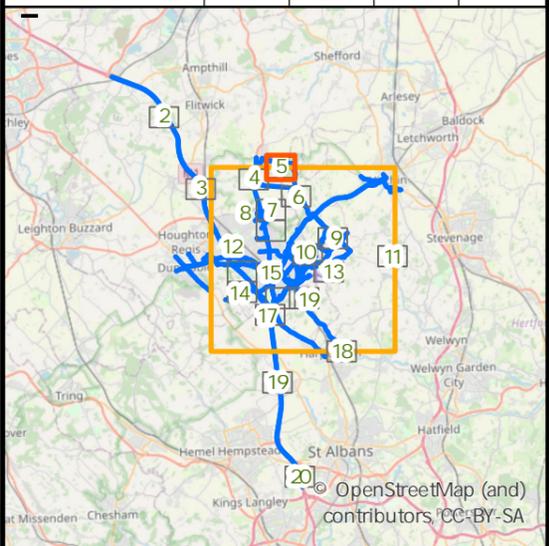


This drawing may contain mapping by permission of Ordnance Survey on behalf of HMSO © Crown Copyright and database rights 2019 Ordnance Survey 0100031673

All structure positions are indicative. The proposed works will be subject to detailed design development. The changes will be within limits of deviation specified in the Development Consent Order.

- Legend**
- Modelled road network
 - Grid area
 - Air Quality Management Area
 - Modelled ecological receptor

First Issue	AB	TC	CS	30/11/21	P01
Revision History	Drawn	Checked	Approved	Date	Rev.



Luton Rising
 Our airport. Our community. Our planet.
 Luton Rising
 Hart House Business Centre
 Kimpton Road, Luton, LU2 0LA
 www.lutonrising.org.uk

**London Luton Airport
 Development Consent Order**

Drawing Title
 Figure 7.3b Modelled ecological receptors
 Page: 5 of 20

Purpose of issue SUITABLE FOR INFORMATION				Suitability S2	
Drawn AB	Checked TC	Approved CS	Date 30/11/21	Scale 1:7,000	Size A3

DCO Application Ref. TR020001	APFP Regulation	DCO Document Ref.
----------------------------------	-----------------	-------------------

Drawing Number LLADCO-3C-ARP-000-DR-YE-0110	Revision P01
--	-----------------

© OpenStreetMap (and) contributors, CC-BY-SA

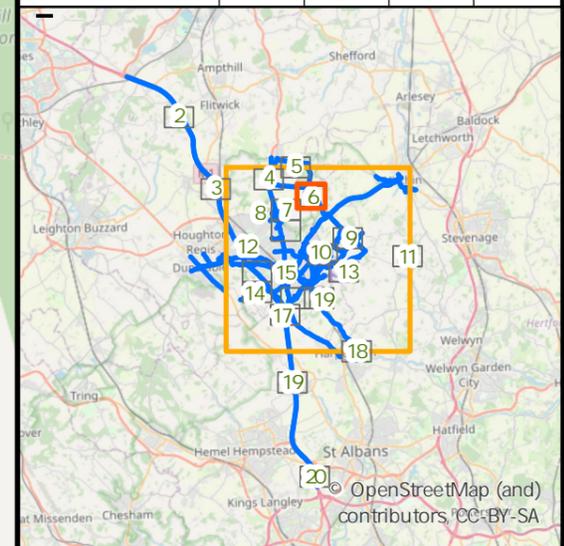


This drawing may contain mapping by permission of Ordnance Survey on behalf of HMSO © Crown Copyright and database rights 2019 Ordnance Survey 0100031673
 All structure positions are indicative. The proposed works will be subject to detailed design development. The changes will be within limits of deviation specified in the Development Consent Order.

Legend

- Modelled road network
- Grid area
- Air Quality Management Area
- Modelled ecological receptor

First Issue	AB	TC	CS	30/11/21	P01
Revision History	Drawn	Checked	Approved	Date	Rev.



Luton Rising
 Our airport. Our community. Our planet.
 Luton Rising
 Hart House Business Centre
 Kimpton Road, Luton, LU2 0LA
 www.lutonrising.org.uk

**London Luton Airport
 Development Consent Order**

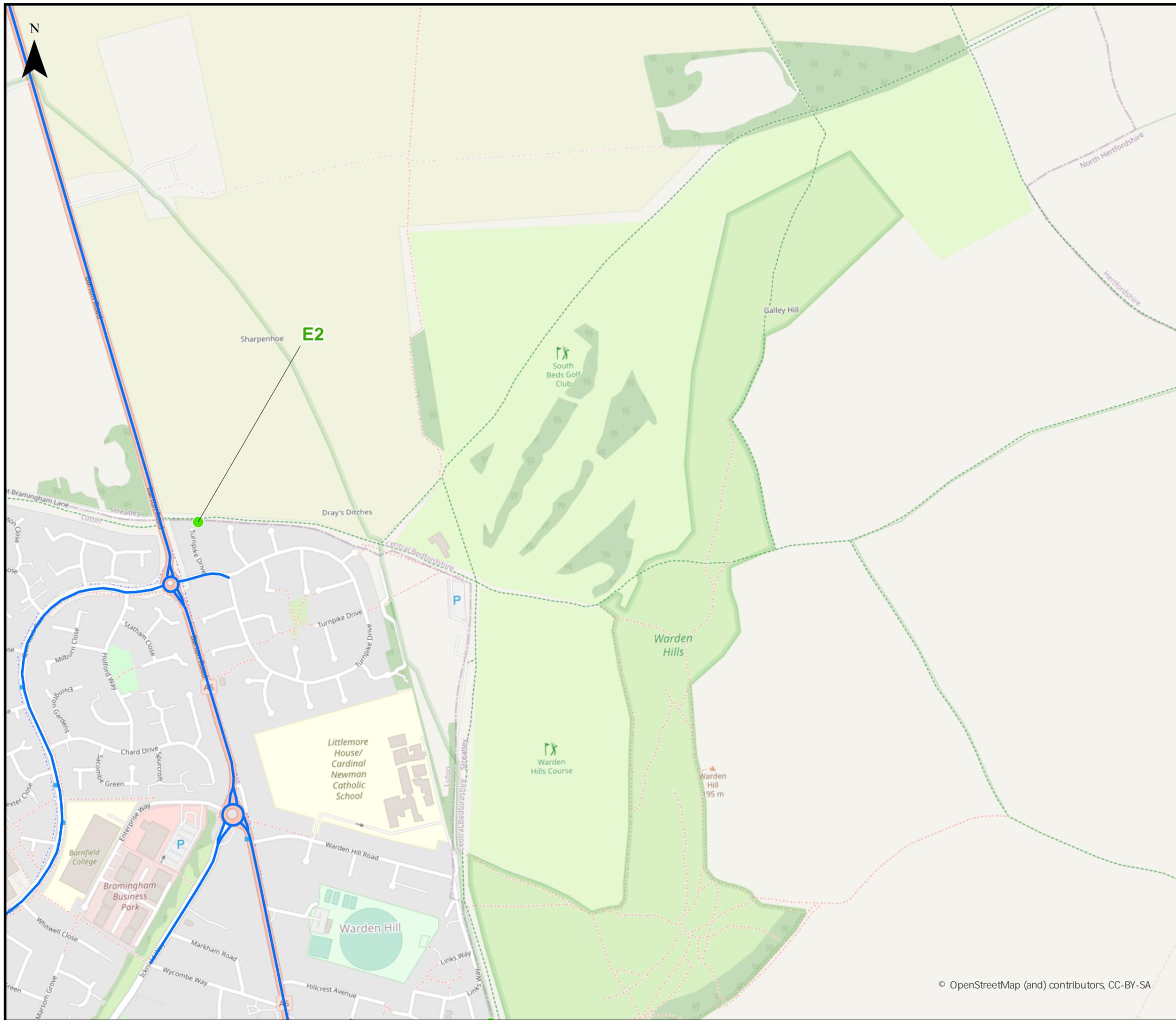
Drawing Title
 Figure 7.3b Modelled ecological receptors
 Page: 6 of 20

Purpose of issue SUITABLE FOR INFORMATION				Suitability S2	
Drawn AB	Checked TC	Approved CS	Date 30/11/21	Scale 1:7,000	Size A3

DCO Application Ref. TR020001	APFP Regulation	DCO Document Ref.
----------------------------------	-----------------	-------------------

Drawing Number LLADCO-3C-ARP-000-DR-YE-0110	Revision P01
--	-----------------

© OpenStreetMap (and) contributors, CC-BY-SA



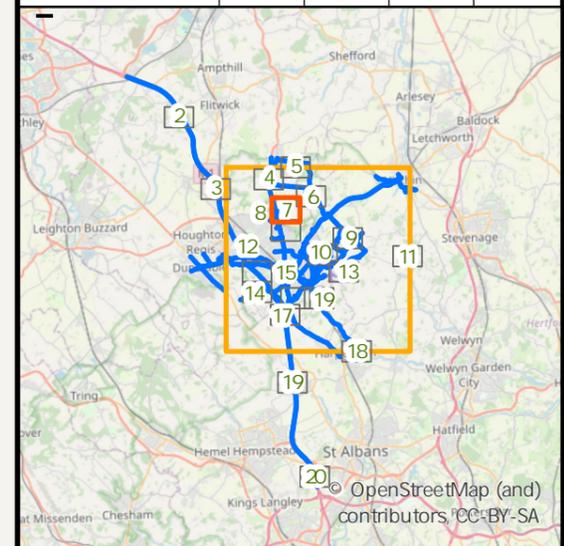
This drawing may contain mapping by permission of Ordnance Survey on behalf of HMSO © Crown Copyright and database rights 2019 Ordnance Survey 0100031673

All structure positions are indicative. The proposed works will be subject to detailed design development. The changes will be within limits of deviation specified in the Development Consent Order.

Legend

- Modelled road network
- Grid area
- Air Quality Management Area
- Modelled ecological receptor

First Issue	AB	TC	CS	30/11/21	P01
Revision History	Drawn	Checked	Approved	Date	Rev.



Luton Rising
 Our airport. Our community. Our planet.
 Luton Rising
 Hart House Business Centre
 Kimpton Road, Luton, LU2 0LA
 www.lutonrising.org.uk

**London Luton Airport
 Development Consent Order**

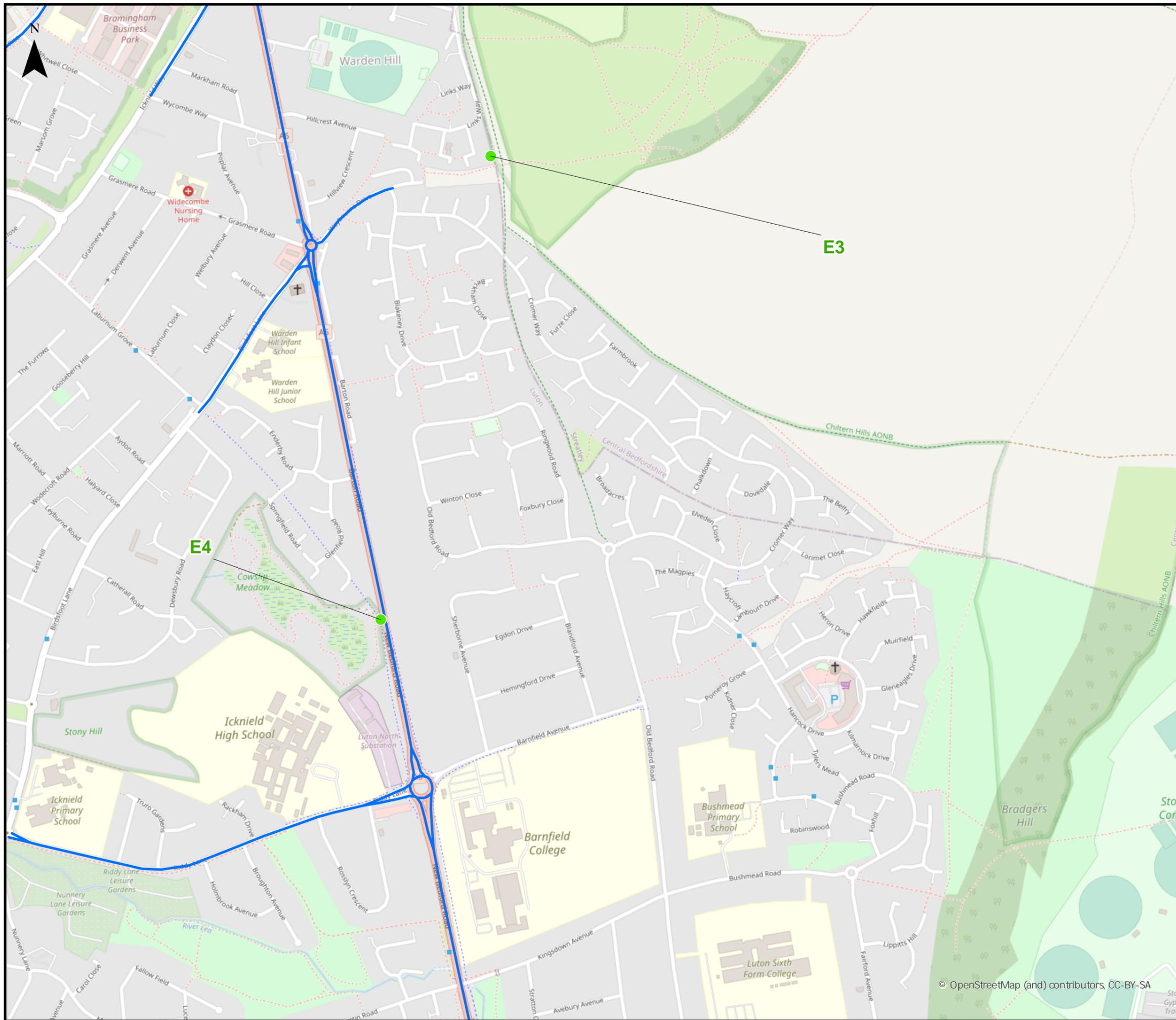
Drawing Title
 Figure 7.3b Modelled ecological receptors
 Page: 7 of 20

Purpose of issue SUITABLE FOR INFORMATION				Suitability S2	
Drawn AB	Checked TC	Approved CS	Date 30/11/21	Scale 1:7,000	Size A3

DCO Application Ref. TR020001	APFP Regulation	DCO Document Ref.
----------------------------------	-----------------	-------------------

Drawing Number LLADCO-3C-ARP-0000-DR-YE-0110	Revision P01
---	-----------------

© OpenStreetMap (and) contributors, CC-BY-SA



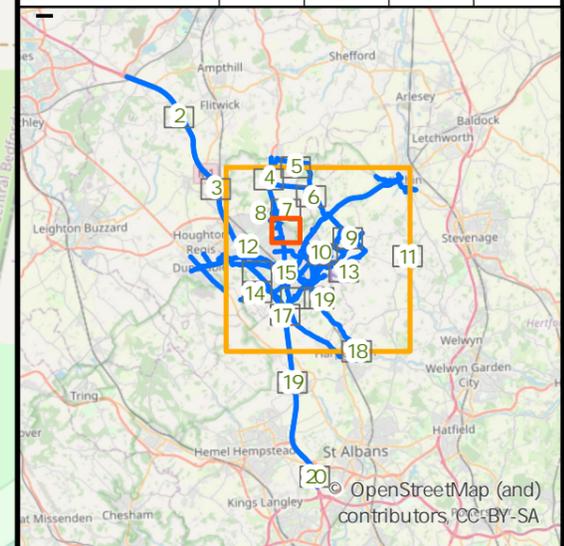
This drawing may contain mapping by permission of Ordnance Survey on behalf of HMSO © Crown Copyright and database rights 2019 Ordnance Survey 0100031673

All structure positions are indicative. The proposed works will be subject to detailed design development. The changes will be within limits of deviation specified in the Development Consent Order.

Legend

- Modelled road network
- Grid area
- Air Quality Management Area
- Modelled ecological receptor

First Issue	AB	TC	CS	30/11/21	P01
Revision History	Drawn	Checked	Approved	Date	Rev.



Luton Rising
 Our airport. Our community. Our planet.
 Luton Rising
 Hart House Business Centre
 Kimpton Road, Luton, LU2 0LA
 www.lutonrising.org.uk

**London Luton Airport
 Development Consent Order**

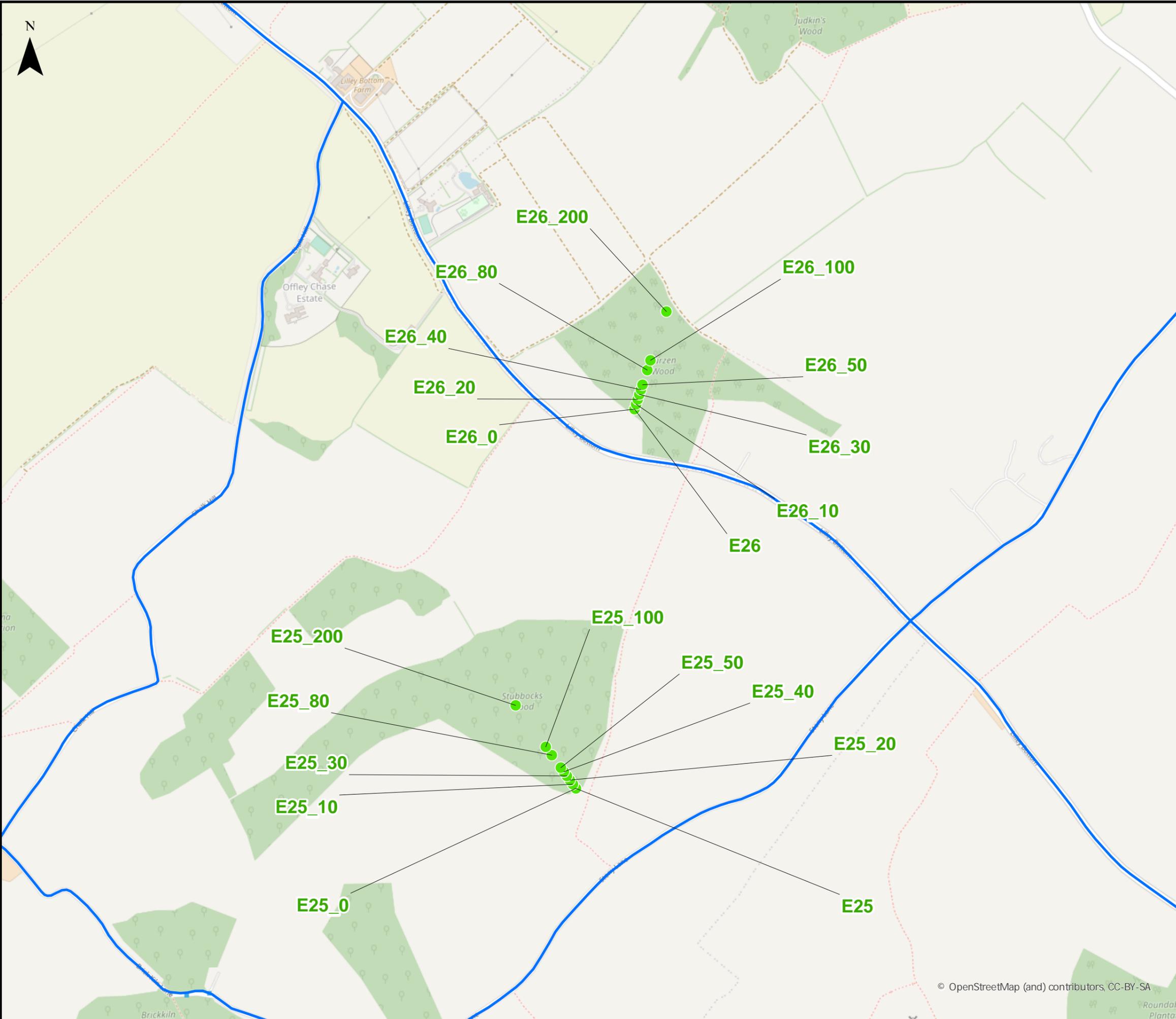
Drawing Title
Figure 7.3b Modelled ecological receptors
 Page: 8 of 20

Purpose of issue SUITABLE FOR INFORMATION				Suitability S2	
Drawn AB	Checked TC	Approved CS	Date 30/11/21	Scale 1:7,000	Size A3

DCO Application Ref. TR020001	APFP Regulation	DCO Document Ref.
----------------------------------	-----------------	-------------------

Drawing Number LLADCO-3C-ARP-0000-DR-YE-0110	Revision P01
---	-----------------

© OpenStreetMap (and) contributors, CC-BY-SA

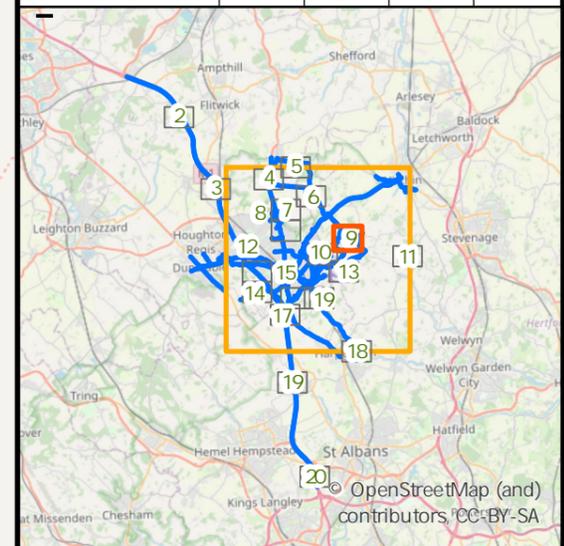


This drawing may contain mapping by permission of Ordnance Survey on behalf of HMSO © Crown Copyright and database rights 2019 Ordnance Survey 0100031673
 All structure positions are indicative. The proposed works will be subject to detailed design development. The changes will be within limits of deviation specified in the Development Consent Order.

Legend

- Modelled road network
- Grid area
- Air Quality Management Area
- Modelled ecological receptor

First Issue	AB	TC	CS	30/11/21	P01
Revision History	Drawn	Checked	Approved	Date	Rev.

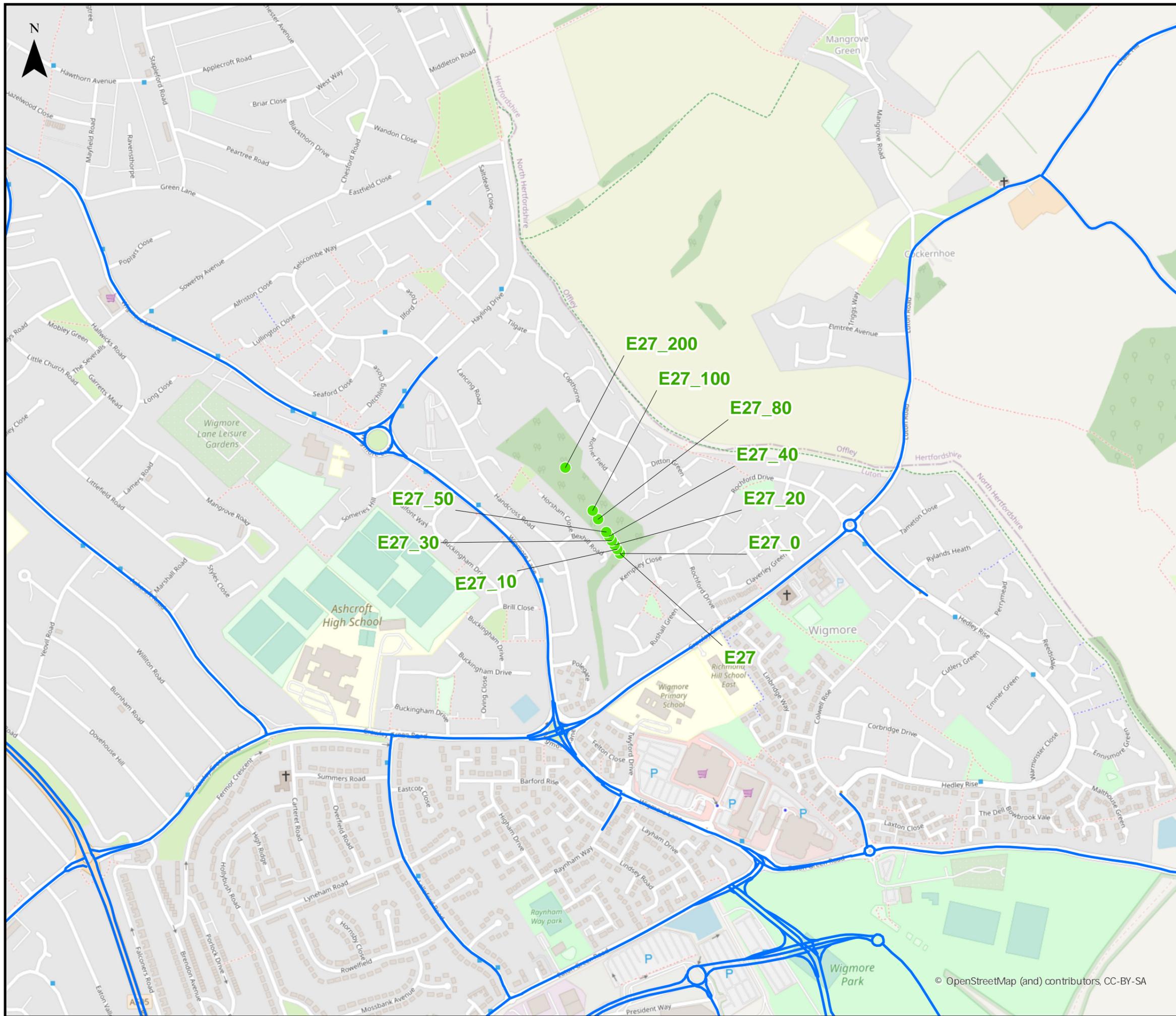


Luton Rising
 Our airport. Our community. Our planet.
 Luton Rising
 Hart House Business Centre
 Kimpton Road, Luton, LU2 0LA
 www.lutonrising.org.uk

**London Luton Airport
 Development Consent Order**

Drawing Title
 Figure 7.3b Modelled ecological receptors
 Page: 9 of 20

Purpose of issue SUITABLE FOR INFORMATION				Suitability S2	
Drawn AB	Checked TC	Approved CS	Date 30/11/21	Scale 1:7,000	Size A3
DCO Application Ref. TR020001		APFP Regulation	DCO Document Ref.		
Drawing Number LLADCO-3C-ARP-0000-DR-YE-0110					Revision P01
Project - Phase - Originator - Asset/Zone - Sub Asset - Type - Discp. - Number					



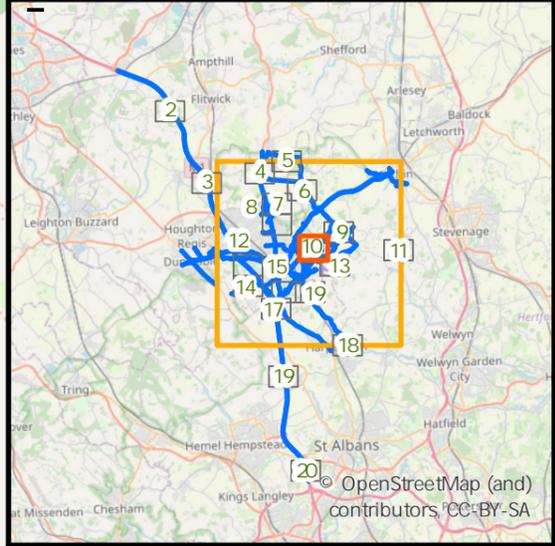
This drawing may contain mapping by permission of Ordnance Survey on behalf of HMSO © Crown Copyright and database rights 2019 Ordnance Survey 0100031673

All structure positions are indicative. The proposed works will be subject to detailed design development. The changes will be within limits of deviation specified in the Development Consent Order.

Legend

- Modelled road network
- Grid area
- Air Quality Management Area
- Modelled ecological receptor

First Issue	AB	TC	CS	30/11/21	P01
Revision History	Drawn	Checked	Approved	Date	Rev.



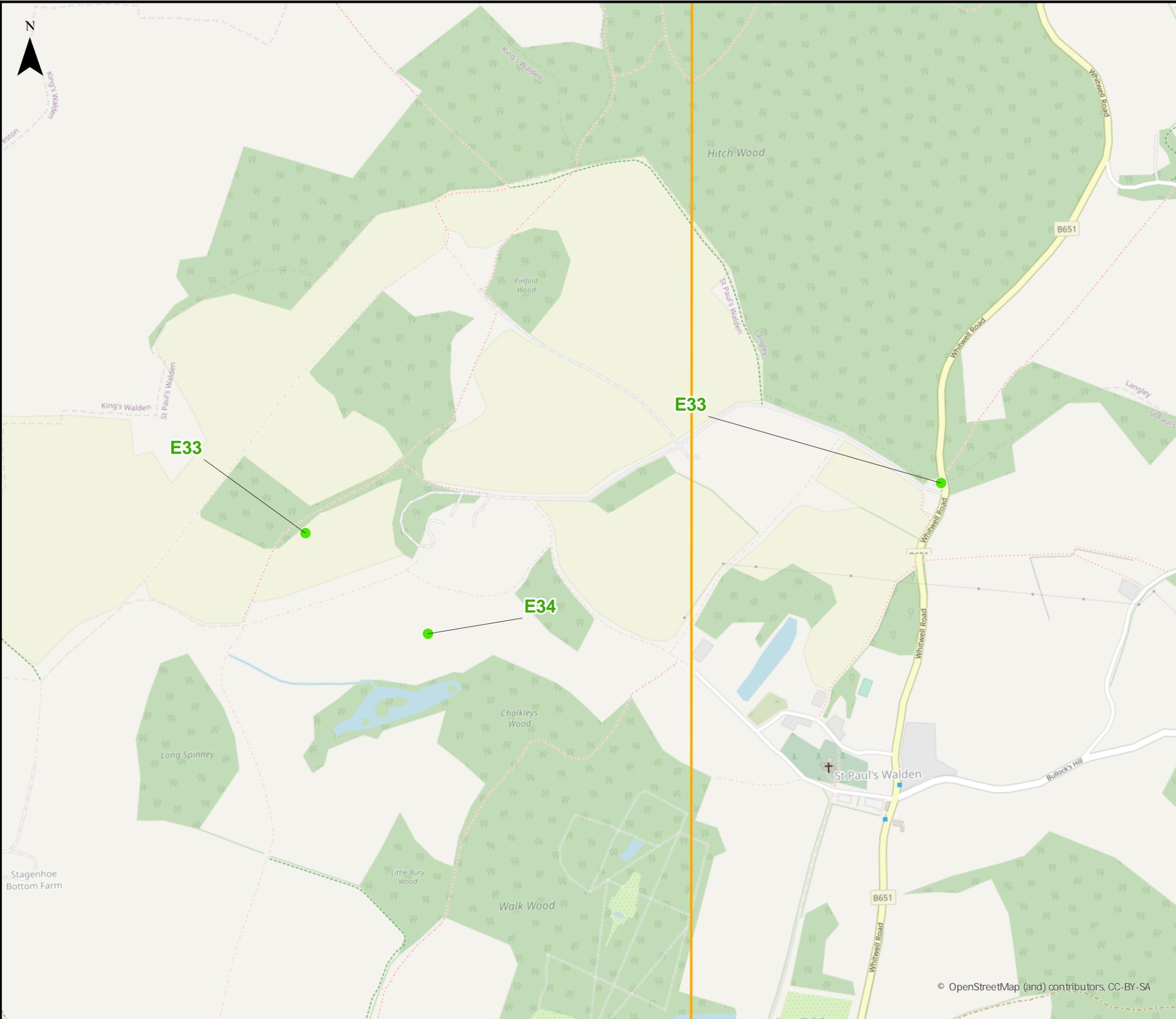
Luton Rising
 Our airport. Our community. Our planet.
 Luton Rising
 Hart House Business Centre
 Kimpton Road, Luton, LU2 0LA
 www.lutonrising.org.uk

**London Luton Airport
 Development Consent Order**

Drawing Title
Figure 7.3b Modelled ecological receptors
 Page: 10 of 20

Purpose of issue			Suitability		
SUITABLE FOR INFORMATION			S2		
Drawn	Checked	Approved	Date	Scale	Size
AB	TC	CS	30/11/21	1:7,000	A3
DCO Application Ref.		APFP Regulation	DCO Document Ref.		
TR020001					
Drawing Number					Revision
LLADCO-3C-ARP-0000-DR-YE-0110					P01
Project - Phase - Originator - Asset/Zone - Sub Asset - Type - Discp - Number					

© OpenStreetMap (and) contributors, CC-BY-SA



This drawing may contain mapping by permission of Ordnance Survey on behalf of HMSO © Crown Copyright and database rights 2019 Ordnance Survey 0100031673

All structure positions are indicative. The proposed works will be subject to detailed design development. The changes will be within limits of deviation specified in the Development Consent Order.

- Legend**
- Modelled road network
 - Grid area
 - Air Quality Management Area
 - Modelled ecological receptor

First Issue	AB	TC	CS	30/11/21	P01
Revision History	Drawn	Checked	Approved	Date	Rev.



Luton Rising
 Our airport. Our community. Our planet.
 Luton Rising
 Hart House Business Centre
 Kimpton Road, Luton, LU2 0LA
 www.lutonrising.org.uk

**London Luton Airport
 Development Consent Order**

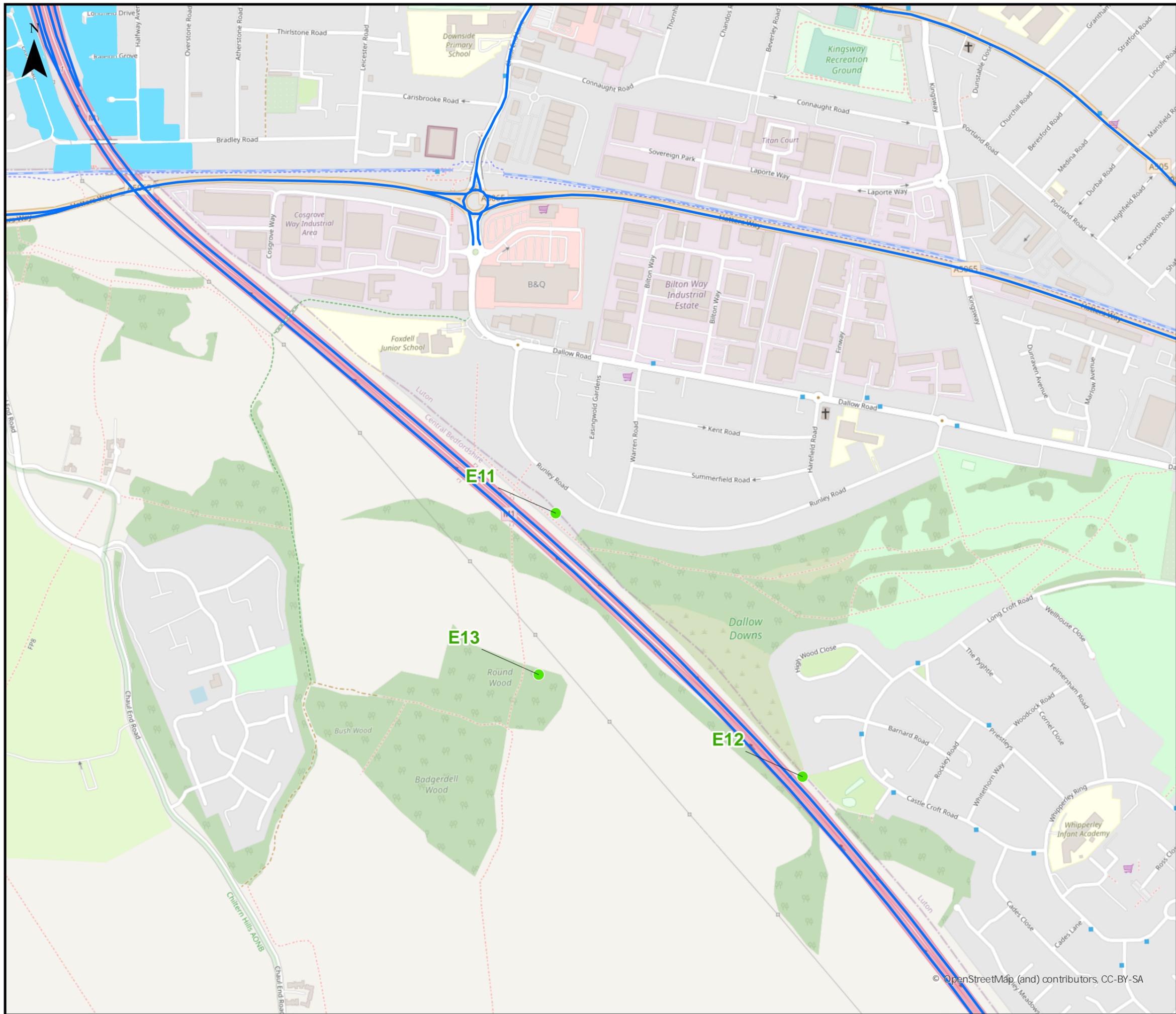
Drawing Title
 Figure 7.3b Modelled ecological receptors
 Page: 11 of 20

Purpose of issue				Suitability	
SUITABLE FOR INFORMATION				S2	
Drawn	Checked	Approved	Date	Scale	Size
AB	TC	CS	30/11/21	1:7,000	A3

DCO Application Ref.	APFP Regulation	DCO Document Ref.
TR020001		

Drawing Number	Revision
LLADCO-3C-ARP-0000-DR-YE-0110	P01
Project - Phase - Originator - Asset/Zone - Sub-Asset - Type - Discp. - Number	

© OpenStreetMap (and) contributors, CC-BY-SA



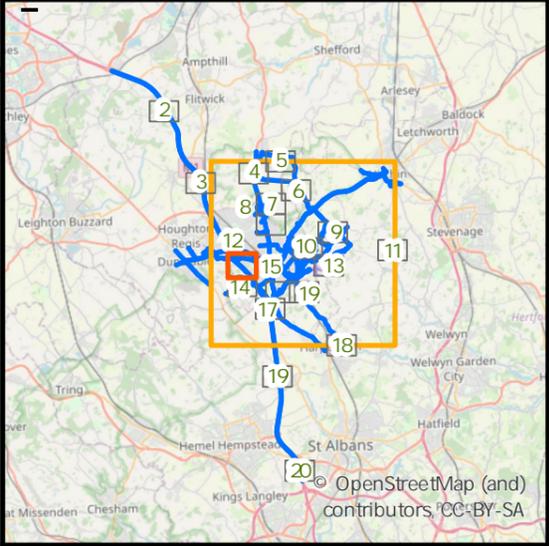
This drawing may contain mapping by permission of Ordnance Survey on behalf of HMSO © Crown Copyright and database rights 2019 Ordnance Survey 0100031673

All structure positions are indicative. The proposed works will be subject to detailed design development. The changes will be within limits of deviation specified in the Development Consent Order.

Legend

- Modelled road network
- Grid area
- Air Quality Management Area
- Modelled ecological receptor

First Issue	AB	TC	CS	30/11/21	P01
Revision History	Drawn	Checked	Approved	Date	Rev.



Luton Rising
 Our airport. Our community. Our planet.
 Luton Rising
 Hart House Business Centre
 Kimpton Road, Luton, LU2 0LA
 www.lutonrising.org.uk

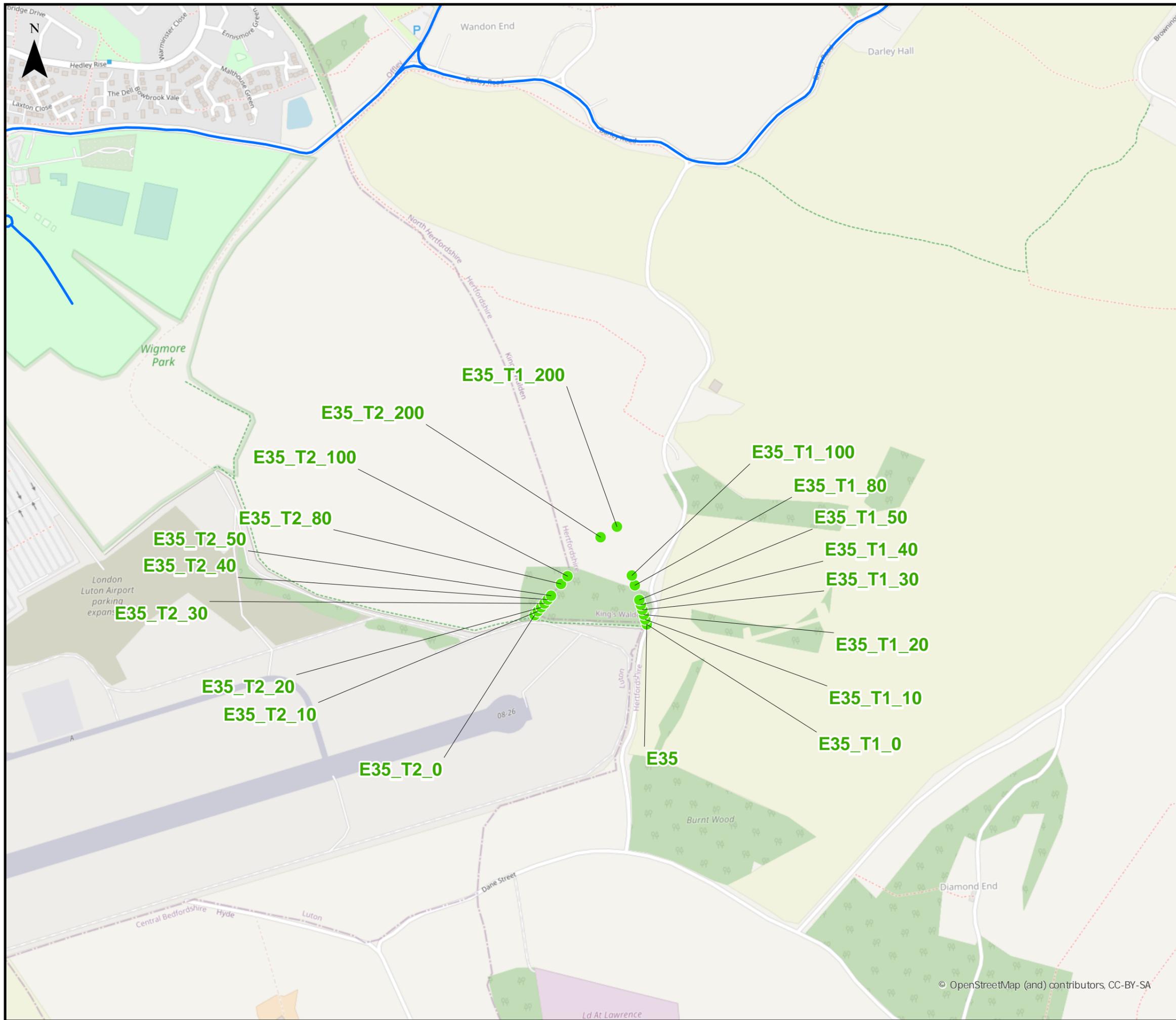
**London Luton Airport
 Development Consent Order**

Drawing Title
Figure 7.3b Modelled ecological receptors
 Page: 12 of 20

Purpose of issue SUITABLE FOR INFORMATION				Suitability S2	
Drawn AB	Checked TC	Approved CS	Date 30/11/21	Scale 1:7,000	Size A3

DCO Application Ref. TR020001	APFP Regulation	DCO Document Ref.
----------------------------------	-----------------	-------------------

Drawing Number LLADCO-3C-ARP-0000-DR-YE-0110	Revision P01
---	-----------------

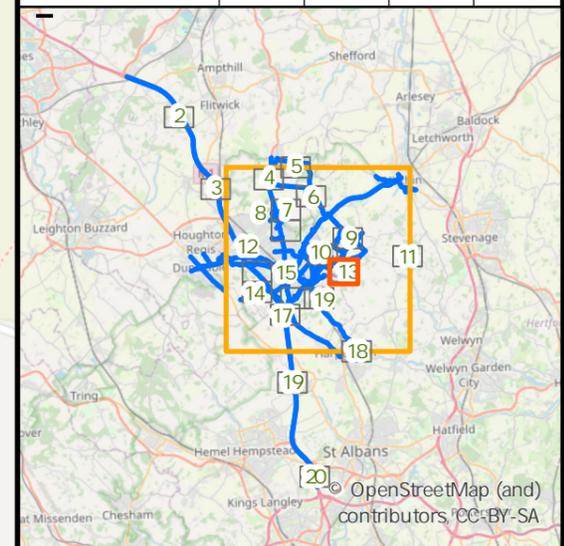


This drawing may contain mapping by permission of Ordnance Survey on behalf of HMSO © Crown Copyright and database rights 2019 Ordnance Survey 0100031673
 All structure positions are indicative. The proposed works will be subject to detailed design development. The changes will be within limits of deviation specified in the Development Consent Order.

Legend

- Modelled road network
- Grid area
- Air Quality Management Area
- Modelled ecological receptor

First Issue	AB	TC	CS	30/11/21	P01
Revision History	Drawn	Checked	Approved	Date	Rev.

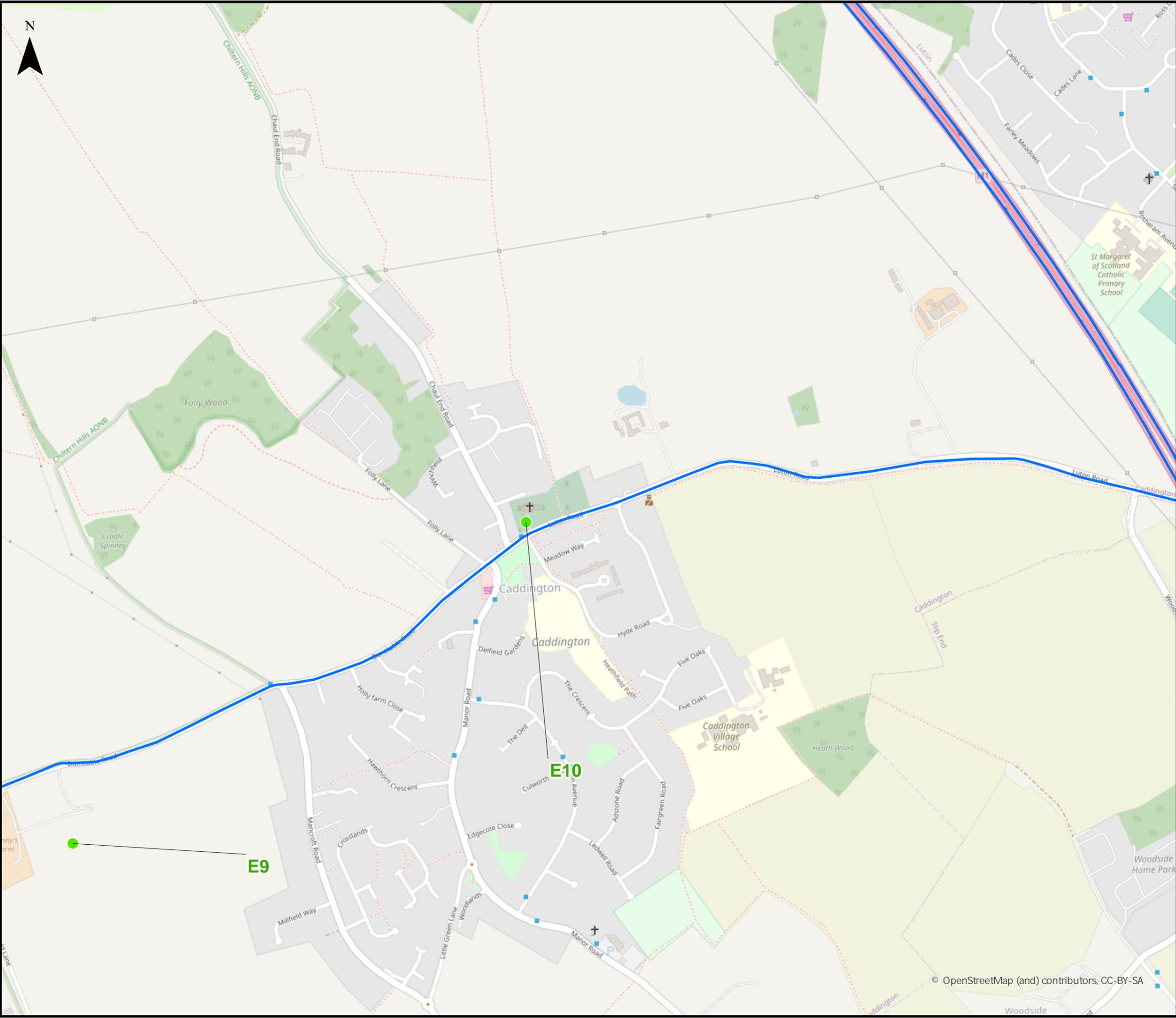


Luton Rising
 Our airport. Our community. Our planet.
 Luton Rising
 Hart House Business Centre
 Kimpton Road, Luton, LU2 0LA
 www.lutonrising.org.uk

**London Luton Airport
 Development Consent Order**

Drawing Title
 Figure 7.3b Modelled ecological receptors
 Page: 13 of 20

Purpose of issue SUITABLE FOR INFORMATION				Suitability S2	
Drawn AB	Checked TC	Approved CS	Date 30/11/21	Scale 1:7,000	Size A3
DCO Application Ref. TR020001		APFP Regulation	DCO Document Ref.		
Drawing Number LLADCO-3C-ARP-0000-DR-YE-0110					Revision P01
Project - Phase - Originator - Asset/Zone - Sub Asset - Type - Disp. - Number					

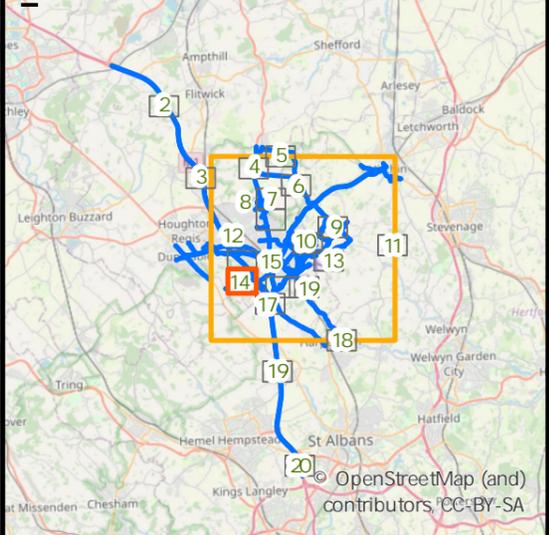


This drawing may contain mapping by permission of Ordnance Survey on behalf of HMSO © Crown Copyright and database rights 2019 Ordnance Survey 0100031673
 All structure positions are indicative. The proposed works will be subject to detailed design development. The changes will be within limits of deviation specified in the Development Consent Order.

Legend

- Modelled road network
- Grid area
- Air Quality Management Area
- Modelled ecological receptor

First Issue	AB	TC	CS	30/11/21	P01
Revision History	Drawn	Checked	Approved	Date	Rev.

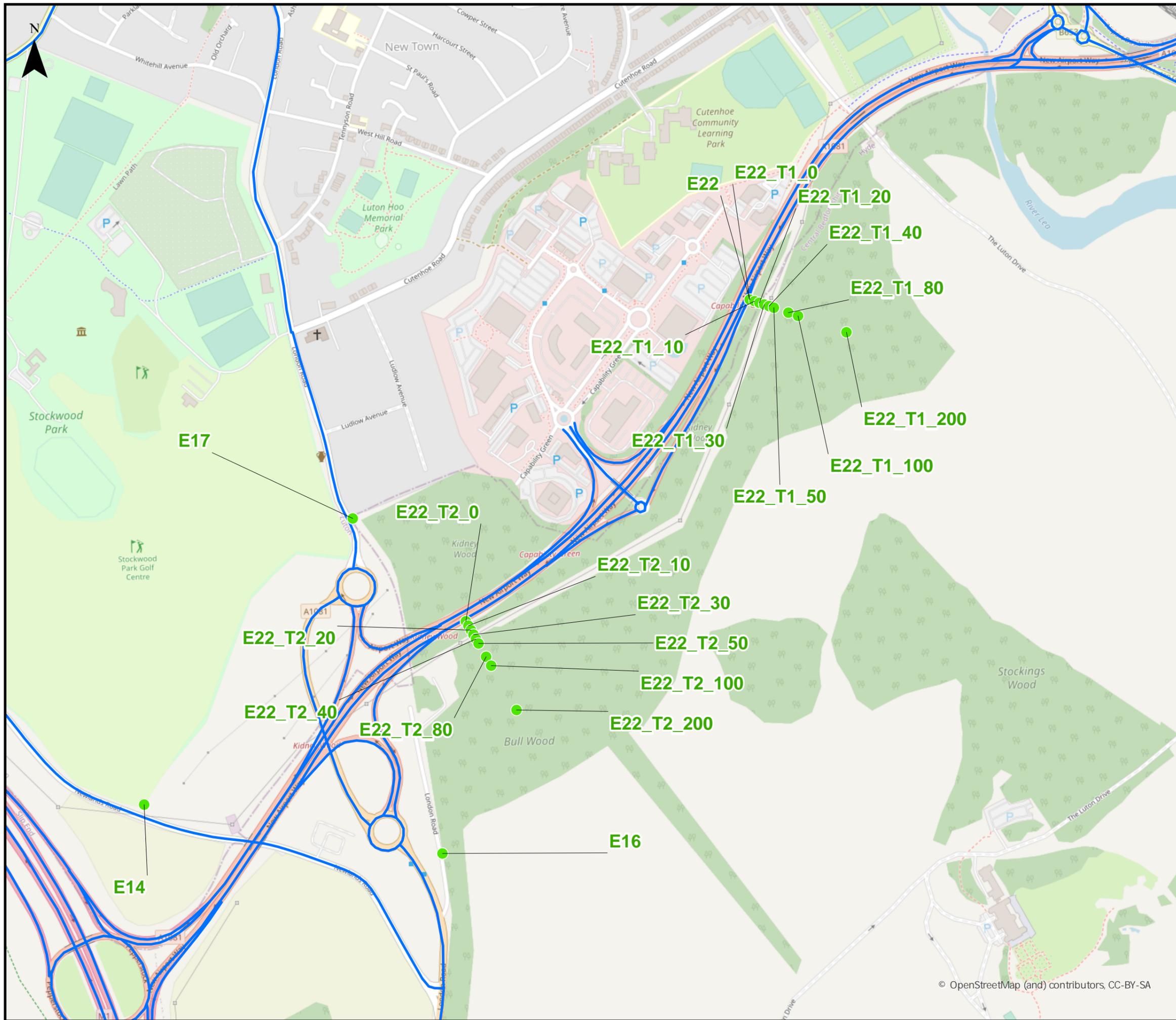


Luton Rising
 Our airport. Our community. Our planet.
 Luton Rising
 Hart House Business Centre
 Kimpton Road, Luton, LU2 0LA
 www.lutonrising.org.uk

**London Luton Airport
 Development Consent Order**

Drawing Title
Figure 7.3b Modelled ecological receptors
 Page: 14 of 20

Purpose of issue				Suitability		
SUITABLE FOR INFORMATION				S2		
Drawn	Checked	Approved	Date	Scale	Size	
AB	TC	CS	30/11/21	1:7,000	A3	
DCO Application Ref.		APFP Regulation	DCO Document Ref.			
TR020001						
Drawing Number					Revision	
LLADCO-3C-ARP-0000-DR-YE-0110					P01	
Project - Phase - Originator - Asset/Zone - Sub Asset - Type - Disp. - Number						



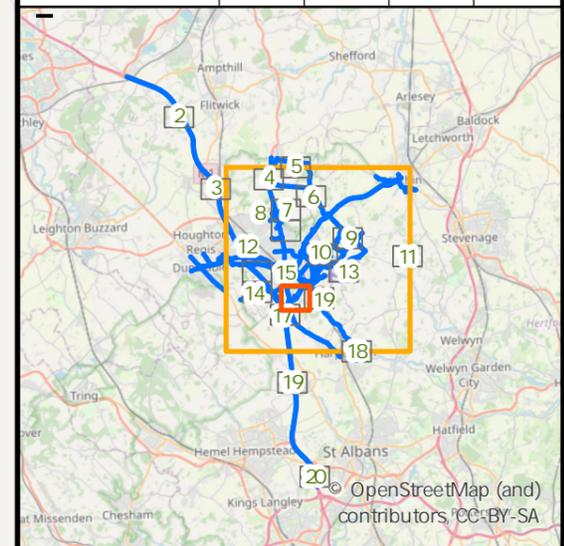
This drawing may contain mapping by permission of Ordnance Survey on behalf of HMSO © Crown Copyright and database rights 2019 Ordnance Survey 0100031673

All structure positions are indicative. The proposed works will be subject to detailed design development. The changes will be within limits of deviation specified in the Development Consent Order.

Legend

- Modelled road network
- Grid area
- Air Quality Management Area
- Modelled ecological receptor

First Issue	AB	TC	CS	30/11/21	P01
Revision History	Drawn	Checked	Approved	Date	Rev.



Luton Rising
 Our airport. Our community. Our planet.
 Luton Rising
 Hart House Business Centre
 Kimpton Road, Luton, LU2 0LA
 www.lutonrising.org.uk

**London Luton Airport
 Development Consent Order**

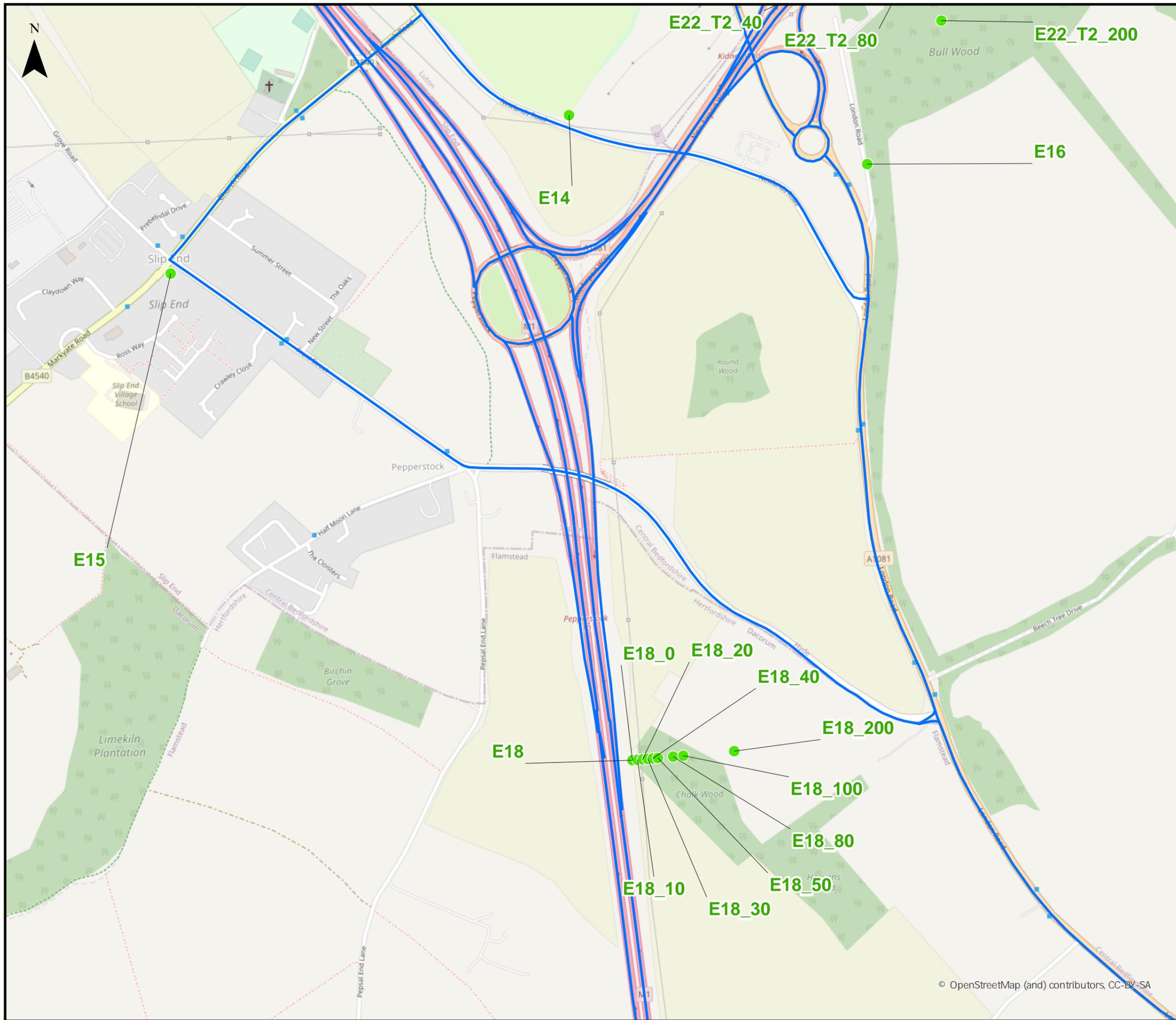
Drawing Title
 Figure 7.3b Modelled ecological receptors
 Page: 15 of 20

Purpose of issue SUITABLE FOR INFORMATION				Suitability S2	
Drawn AB	Checked TC	Approved CS	Date 30/11/21	Scale 1:7,000	Size A3

DCO Application Ref. TR020001	APFP Regulation	DCO Document Ref.
----------------------------------	-----------------	-------------------

Drawing Number LLADCO-3C-ARP-0000-DR-YE-0110	Revision P01
---	-----------------

© OpenStreetMap (and) contributors, CC-BY-SA



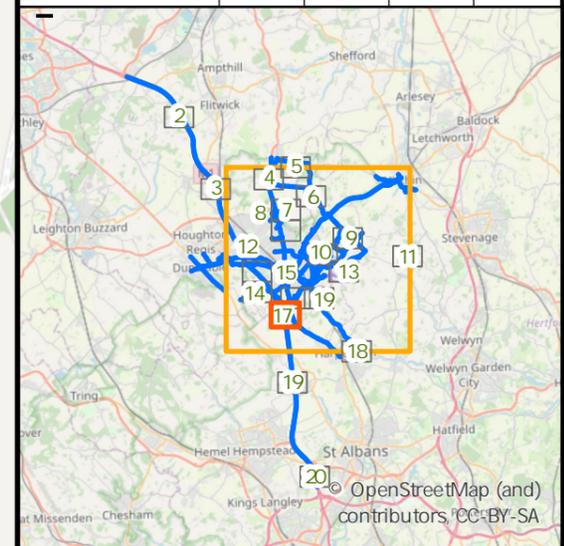
This drawing may contain mapping by permission of Ordnance Survey on behalf of HMSO © Crown Copyright and database rights 2019 Ordnance Survey 0100031673

All structure positions are indicative. The proposed works will be subject to detailed design development. The changes will be within limits of deviation specified in the Development Consent Order.

Legend

- Modelled road network
- Grid area
- Air Quality Management Area
- Modelled ecological receptor

First Issue	AB	TC	CS	30/11/21	P01
Revision History	Drawn	Checked	Approved	Date	Rev.



Luton Rising
 Our airport. Our community. Our planet.
 Luton Rising
 Hart House Business Centre
 Kimpton Road, Luton, LU2 0LA
 www.lutonrising.org.uk

**London Luton Airport
 Development Consent Order**

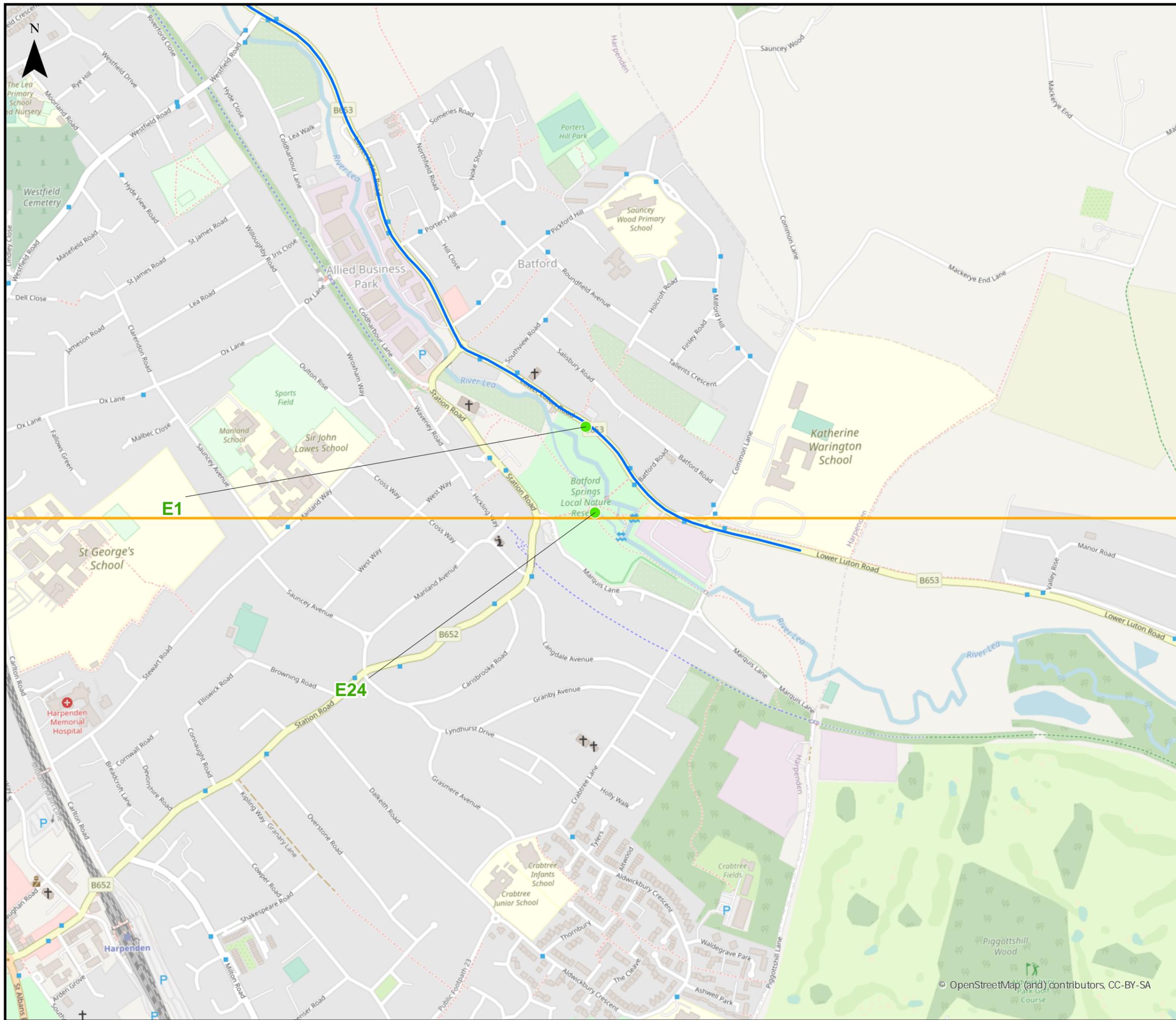
Drawing Title
 Figure 7.3b Modelled ecological receptors
 Page: 16 of 20

Purpose of issue SUITABLE FOR INFORMATION				Suitability S2	
Drawn AB	Checked TC	Approved CS	Date 30/11/21	Scale 1:7,000	Size A3

DCO Application Ref. TR020001	APFP Regulation	DCO Document Ref.
----------------------------------	-----------------	-------------------

Drawing Number LLADCO-3C-ARP-000-DR-YE-0110	Revision P01
--	-----------------

© OpenStreetMap (and) contributors, CC-BY-SA



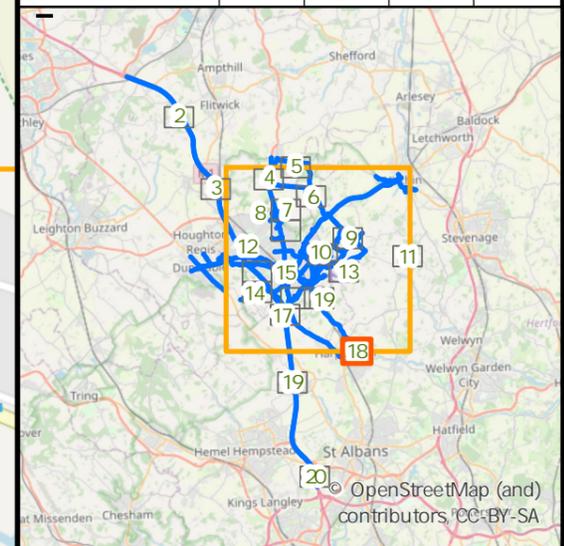
This drawing may contain mapping by permission of Ordnance Survey on behalf of HMSO © Crown Copyright and database rights 2019 Ordnance Survey 0100031673

All structure positions are indicative. The proposed works will be subject to detailed design development. The changes will be within limits of deviation specified in the Development Consent Order.

Legend

- Modelled road network
- Grid area
- Air Quality Management Area
- Modelled ecological receptor

First Issue	AB	TC	CS	30/11/21	P01
Revision History	Drawn	Checked	Approved	Date	Rev.



Luton Rising
 Our airport. Our community. Our planet.
 Luton Rising
 Hart House Business Centre
 Kimpton Road, Luton, LU2 0LA
 www.lutonrising.org.uk

**London Luton Airport
 Development Consent Order**

Drawing Title
Figure 7.3b Modelled ecological receptors
 Page: 17 of 20

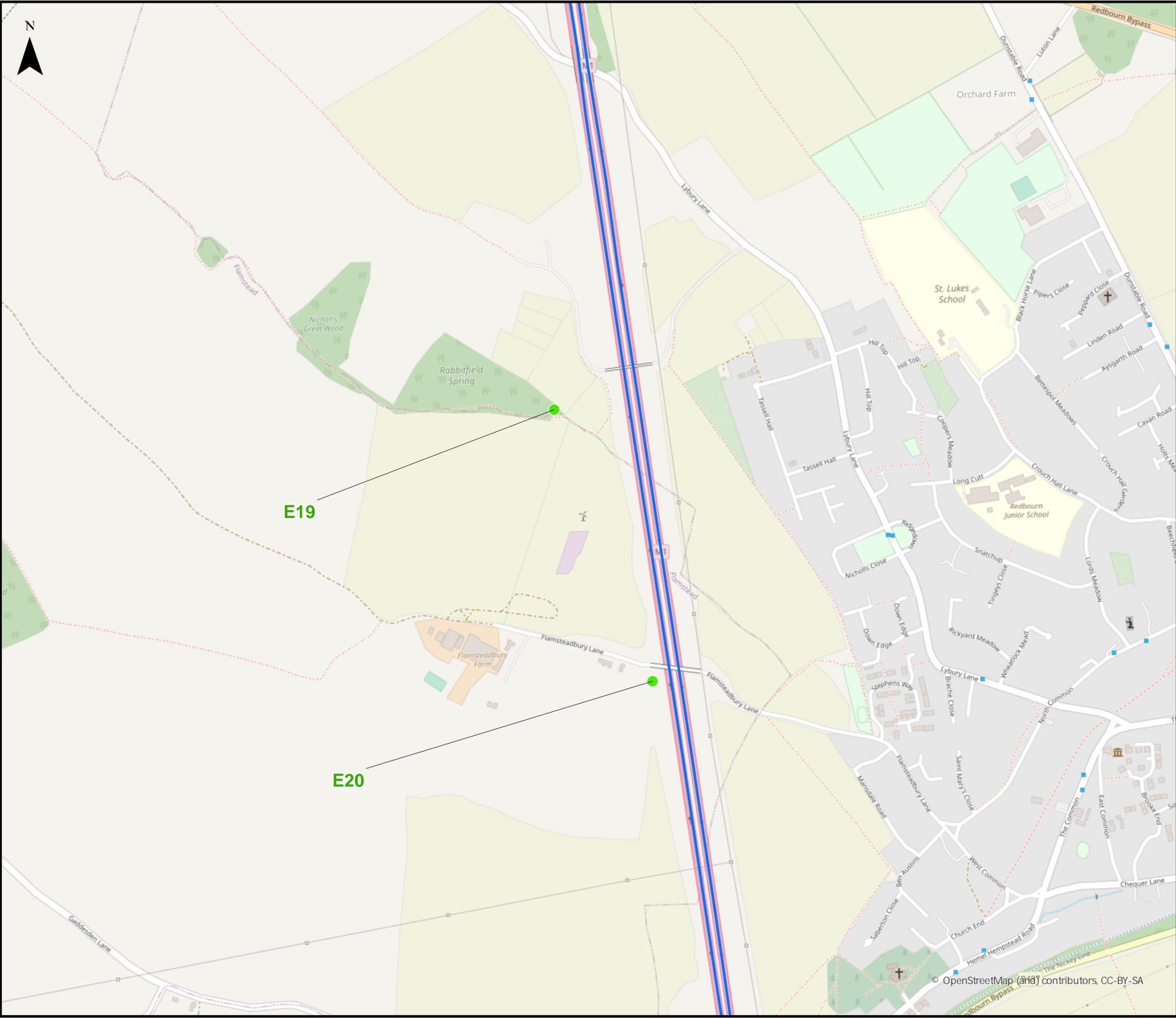
Purpose of issue SUITABLE FOR INFORMATION				Suitability S2	
Drawn AB	Checked TC	Approved CS	Date 30/11/21	Scale 1:7,000	Size A3

DCO Application Ref. TR020001	APFP Regulation	DCO Document Ref.
----------------------------------	-----------------	-------------------

Drawing Number LLADCO-3C-ARP-000-DR-YE-0110	Revision P01
--	-----------------

Project - Phase - Originator - Asset/Zone - Sub Asset - Type - Discp - Number

© OpenStreetMap (and) contributors, CC-BY-SA

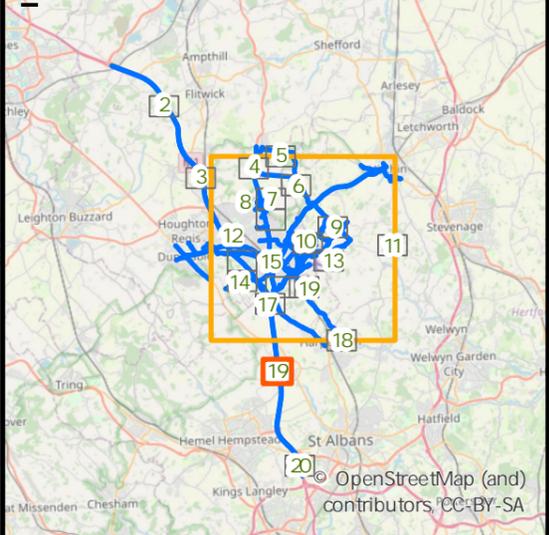


This drawing may contain mapping by permission of Ordnance Survey on behalf of HMSO © Crown Copyright and database rights 2019 Ordnance Survey 0100031673
 All structure positions are indicative. The proposed works will be subject to detailed design development. The changes will be within limits of deviation specified in the Development Consent Order.

Legend

- Modelled road network
- Grid area
- Air Quality Management Area
- Modelled ecological receptor

First Issue	AB	TC	CS	30/11/21	P01
Revision History	Drawn	Checked	Approved	Date	Rev.



Luton Rising
 Our airport. Our community. Our planet.
 Luton Rising
 Hart House Business Centre
 Kimpton Road, Luton, LU2 0LA
 www.lutonrising.org.uk

**London Luton Airport
 Development Consent Order**

Drawing Title
Figure 7.3b Modelled ecological receptors
 Page: 18 of 20

Purpose of issue SUITABLE FOR INFORMATION				Suitability S2	
Drawn AB	Checked TC	Approved CS	Date 30/11/21	Scale 1:7,000	Size A3

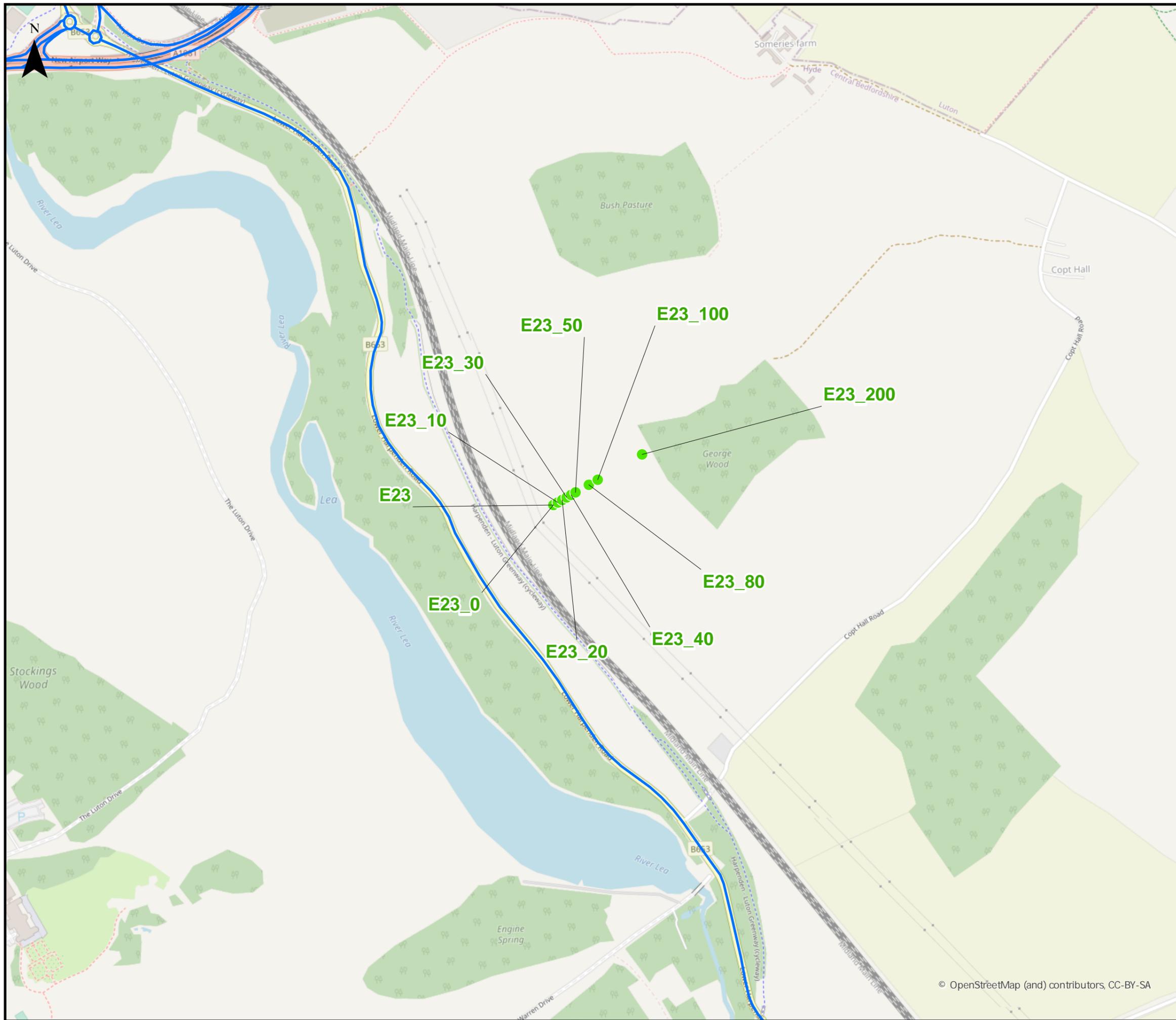
DCO Application Ref. TR020001	APFP Regulation	DCO Document Ref.
----------------------------------	-----------------	-------------------

Drawing Number LLADCO-3C-ARP-000-DR-YE-0110	Revision P01
Project - Phase - Originator - Asset/Zone - Sub Asset - Type - Discp. - Number	

E19

E20

© OpenStreetMap (and) contributors, CC-BY-SA



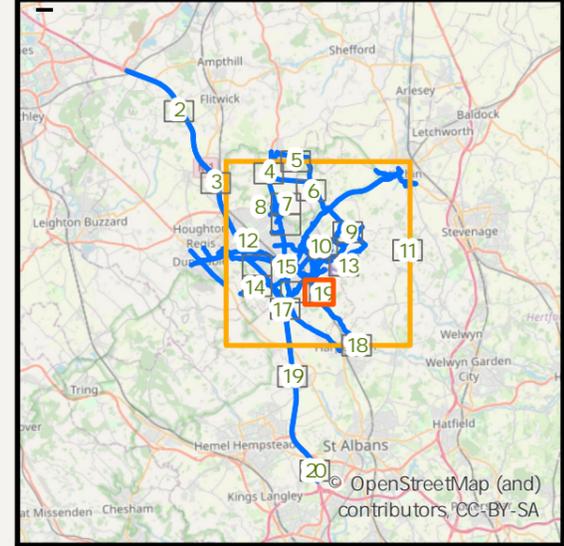
This drawing may contain mapping by permission of Ordnance Survey on behalf of HMSO © Crown Copyright and database rights 2019 Ordnance Survey 0100031673

All structure positions are indicative. The proposed works will be subject to detailed design development. The changes will be within limits of deviation specified in the Development Consent Order.

Legend

- Modelled road network
- Grid area
- Air Quality Management Area
- Modelled ecological receptor

First Issue	AB	TC	CS	30/11/21	P01
Revision History	Drawn	Checked	Approved	Date	Rev.



Luton Rising
 Our airport. Our community. Our planet.
 Luton Rising
 Hart House Business Centre
 Kimpton Road, Luton, LU2 0LA
 www.lutonrising.org.uk

**London Luton Airport
 Development Consent Order**

Drawing Title
Figure 7.3b Modelled ecological receptors
 Page: 19 of 20

Purpose of issue SUITABLE FOR INFORMATION				Suitability S2	
Drawn AB	Checked TC	Approved CS	Date 30/11/21	Scale 1:7,000	Size A3

DCO Application Ref. TR020001	APFP Regulation	DCO Document Ref.
----------------------------------	-----------------	-------------------

Drawing Number LLADCO-3C-ARP-000-DR-YE-0110	Revision P01
--	-----------------

© OpenStreetMap (and) contributors, CC-BY-SA



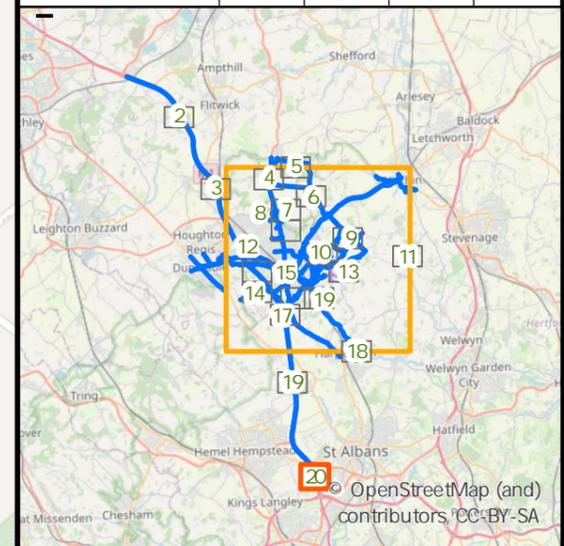
This drawing may contain mapping by permission of Ordnance Survey on behalf of HMSO © Crown Copyright and database rights 2019 Ordnance Survey 0100031673

All structure positions are indicative. The proposed works will be subject to detailed design development. The changes will be within limits of deviation specified in the Development Consent Order.

Legend

- Modelled road network
- Grid area
- Air Quality Management Area
- Modelled ecological receptor

First Issue	AB	TC	CS	30/11/21	P01
Revision History	Drawn	Checked	Approved	Date	Rev.



Luton Rising
 Our airport. Our community. Our planet.
 Luton Rising
 Hart House Business Centre
 Kimpton Road, Luton, LU2 0LA
 www.lutonrising.org.uk

**London Luton Airport
 Development Consent Order**

Drawing Title
Figure 7.3b Modelled ecological receptors
 Page: 20 of 20

Purpose of issue SUITABLE FOR INFORMATION				Suitability S2	
Drawn AB	Checked TC	Approved CS	Date 30/11/21	Scale 1:7,000	Size A3

DCO Application Ref. TR020001	APFP Regulation	DCO Document Ref.
----------------------------------	-----------------	-------------------

Drawing Number LLADCO-3C-ARP-0000-DR-YE-0110	Revision P01
---	-----------------

© OpenStreetMap (and) contributors, CC-BY-SA